


## The Institute of Marine Research -A national advisory research institute











### Here we are



- Research stations with labs in Tromsø, Flødevigen, Austevoll og Matre
- Field stations in Porsanger, Rosendal og Etne











# Johan Hjort

## Our research vessels

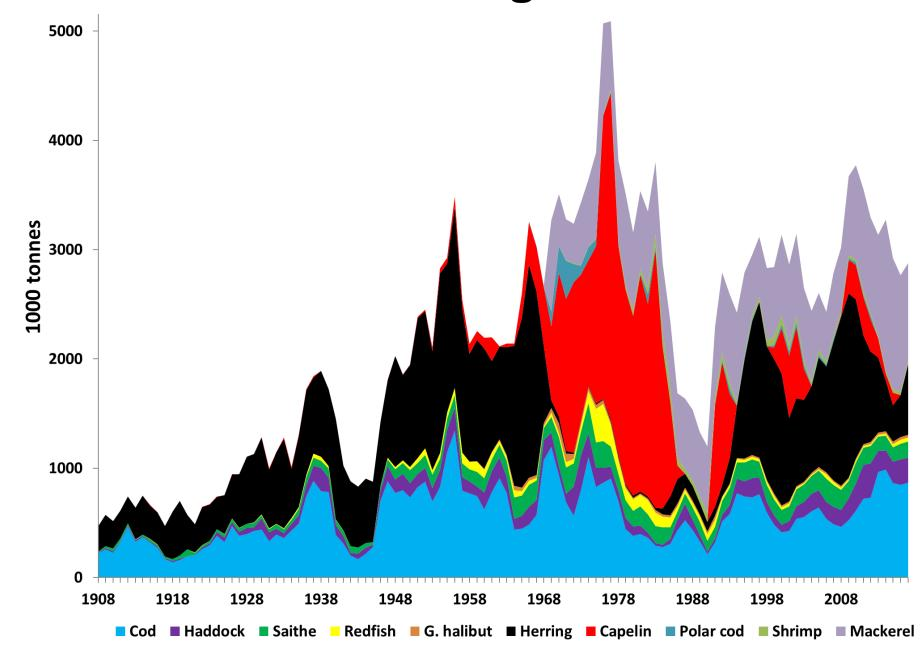








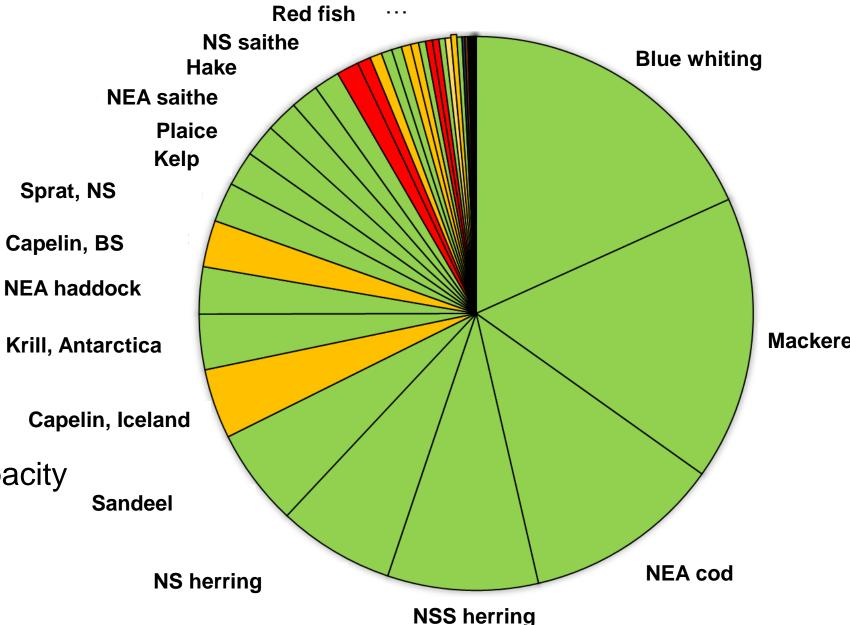
#### Catches from the Norwegian and Barents Seas



From Haug & al 2017

# State of «our» commercial fish stocks

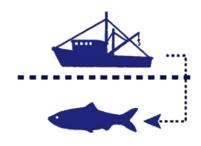
- Relative catch distribution
- Colour indicate state of spawning stock:
  - Full reproductive capacity
  - Increased risk
  - Reduced reproductive capacity





#### **Ecosystem based** fisheries management

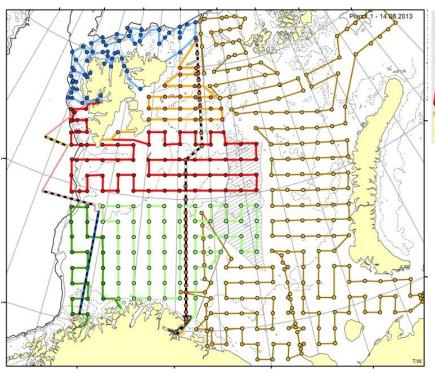
#### **Ecosystem based** management



direct interactions

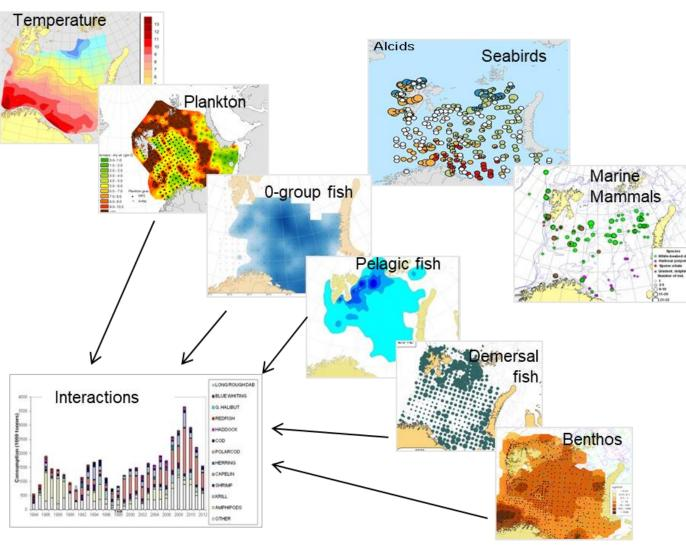


### Ecosystem survey in the Barents Sea IMR (Norway)/PINR0 (Russia)





 Monitoring ecosystem state





## Fish community moving northwards in the Barents Sea due to regional warming 2004







